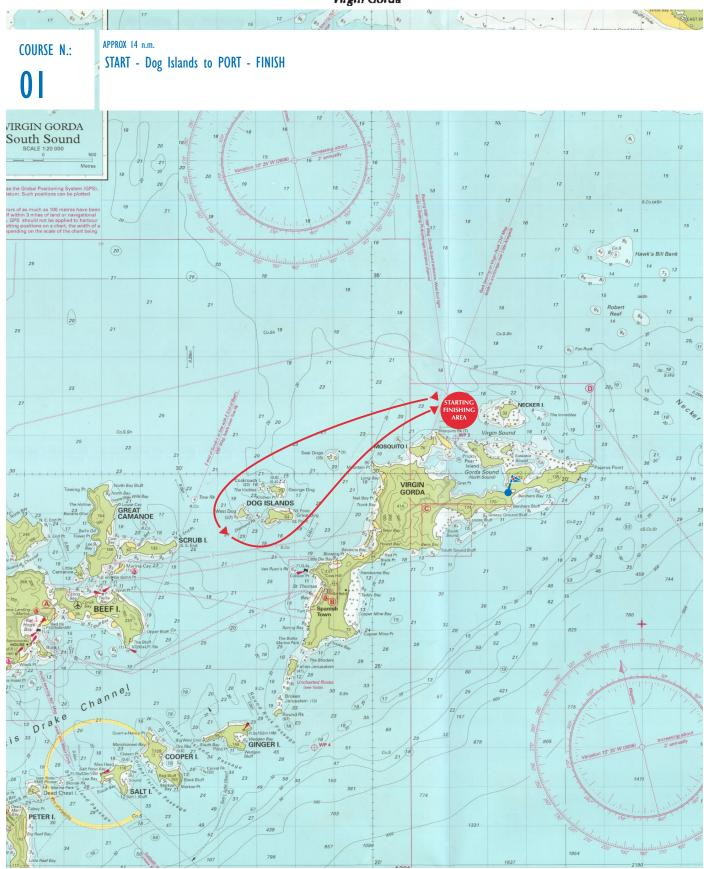
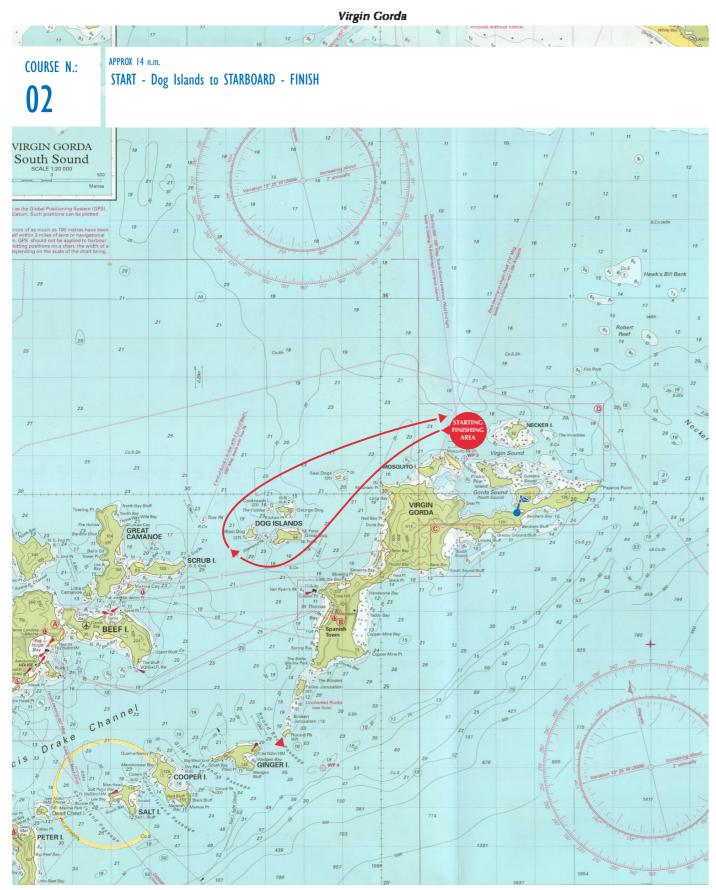


Virgin Gorda







THE LENGHT OF THE COURSE IN MILES, THE COURSE MARKED, THE SYMBOLS AND THE POSITION OF THE MARKS ARE PURELY INDICATIVE

Bo Viet Ch 16
Leverwick Bay Marina (Gorda Sound)
12 +1 284 495 7421

APPENDIX BRAVO
COASTAL AND ISLAND COURSES



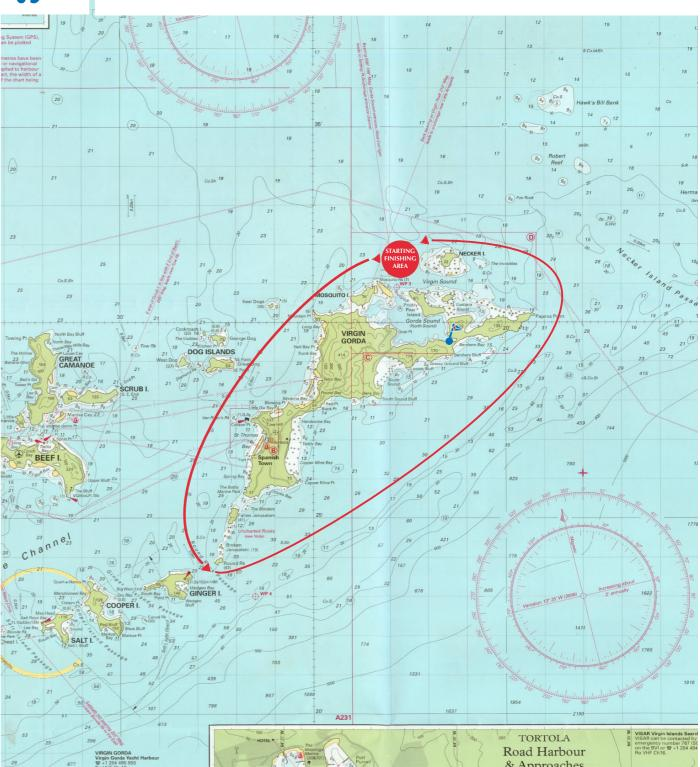
# YACHT CLUB COSTA SMERALDA

Virgin Gorda

COURSE N.: APPROX 25 n.m.

START - Dog Islands to STARBOARD - Round Rock to PORT - Necker Island to PORT - FINISH

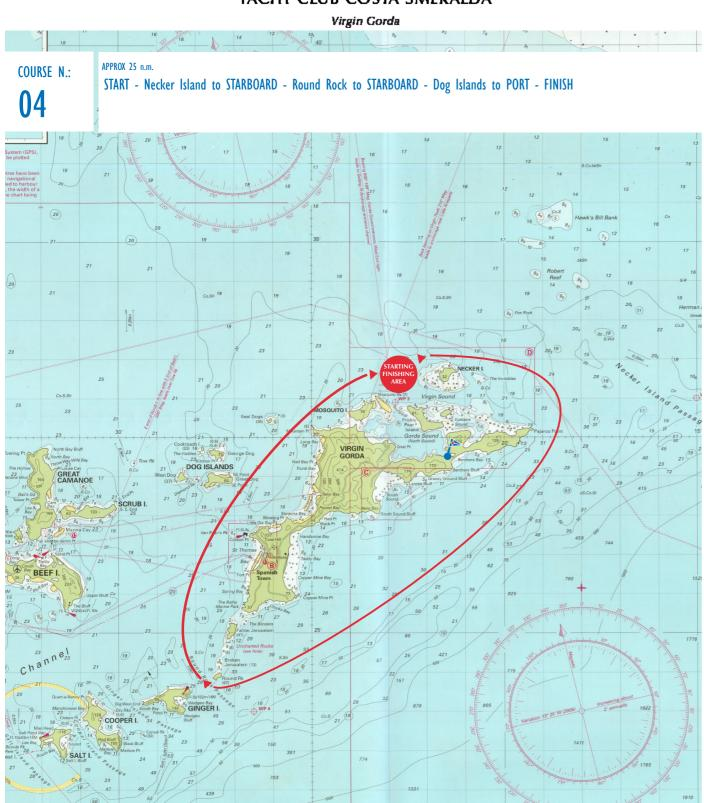
03











THE LENGHT OF THE COURSE IN MILES, THE COURSE MARKED, THE SYMBOLS AND THE POSITION OF THE MARKS ARE PURELY INDICATIVE

TORTOLA

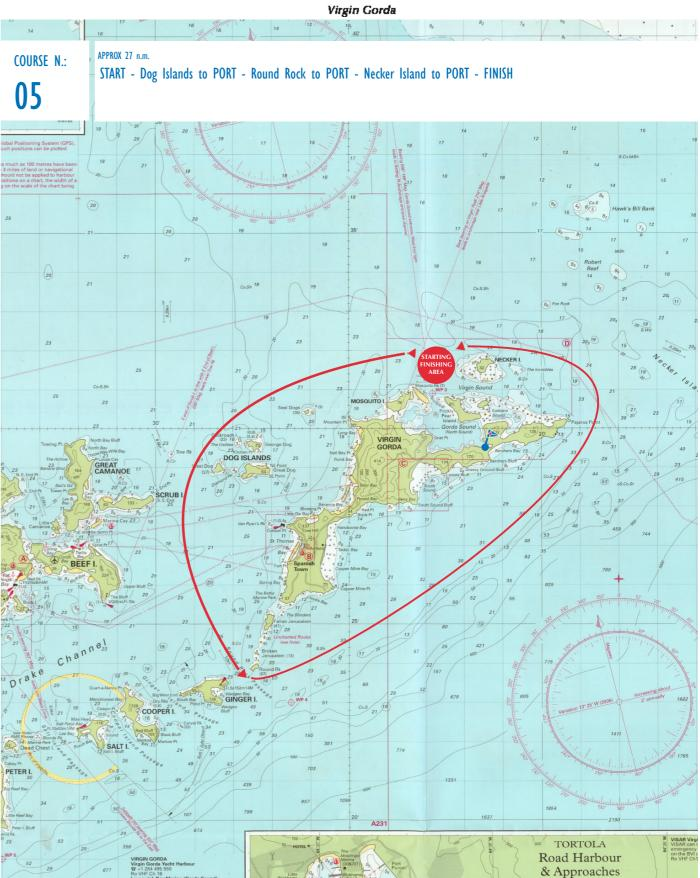
Road Harbour

& Approaches





# YACHT CLUB COSTA SMERALDA









Virgin Gorda

COURSE N.:

APPROX 27 n.m.

START - Necker Island to STARBOARD - Round Rock to STARBOARD - Dog Islands to STARBOARD - FINISH

O6

Marea Jay 20

THE LENGHT OF THE COURSE IN MILES, THE COURSE MARKED, THE SYMBOLS AND THE POSITION OF THE MARKS ARE PURELY INDICATIVE



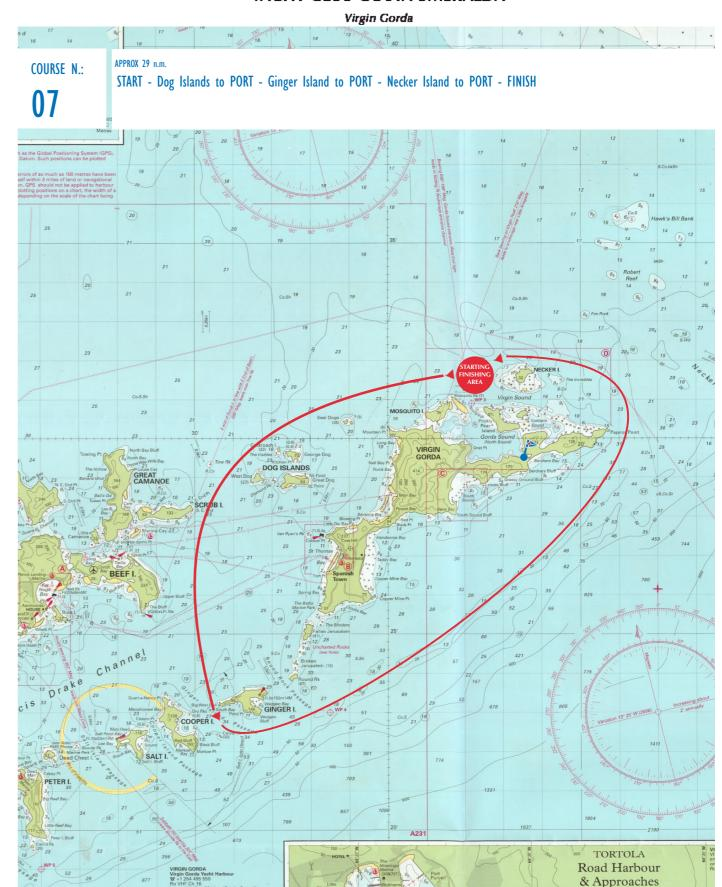
TORTOLA

Road Harbour

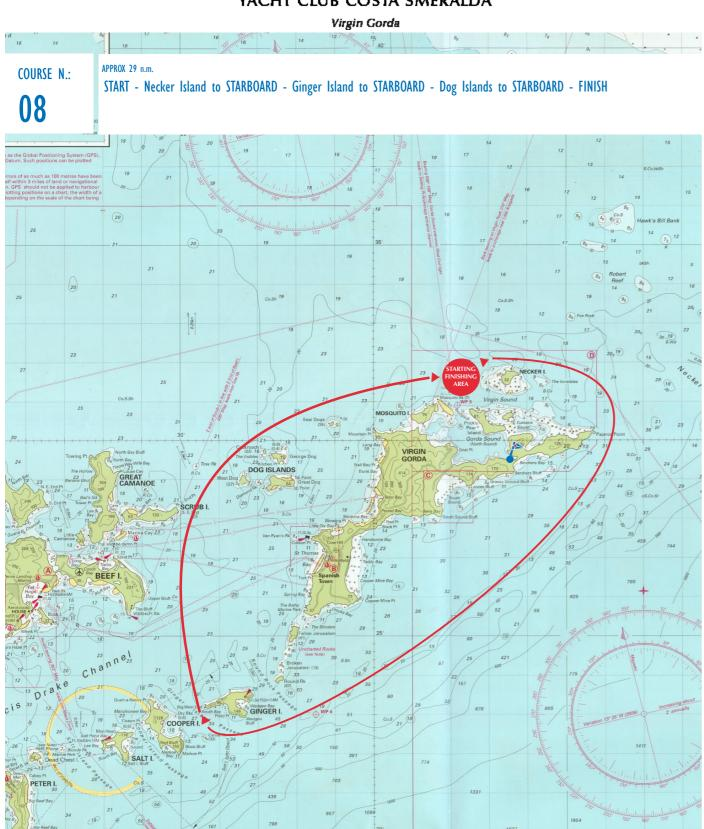
& Approaches



# YACHT CLUB COSTA SMERALDA







THE LENGHT OF THE COURSE IN MILES, THE COURSE MARKED, THE SYMBOLS AND THE POSITION OF THE MARKS ARE PURELY INDICATIVE

3 18°30'30 N 64°22'30 W anchorage or use of facilities Saba Rock Resort (Gords Sound) or 128' 180'30 N 64°34'00 W or 128' 180'30 N 64°34'00 N 64°34'00 W or 128' 180'30 N 64°34'00 N 64°34'00

TORTOLA Road Harbour

& Approaches



# YACHT CLUB COSTA SMERALDA

Virgin Gorda APPROX 28 n.m. COURSE N.: START - Dog Islands to STARDBOARD - Ginger Island to PORT - Necker Island to PORT - FINISH TORTOLA Road Harbour

THE LENGHT OF THE COURSE IN MILES, THE COURSE MARKED, THE SYMBOLS AND THE POSITION OF THE MARKS ARE PURELY INDICATIVE





& Approaches



Virgin Gorda

YACHT CLUB COSTA SMERALDA

APPROX 28 n.m. COURSE N.:

START - Necker Island to STARBOARD - Ginger Island to STARBOARD - Dog Islands to PORT - FINISH



THE LENGHT OF THE COURSE IN MILES, THE COURSE MARKED, THE SYMBOLS AND THE POSITION OF THE MARKS ARE PURELY INDICATIVE

4 18°23'.00 N 64°26'.50 W 5 18°19'.00 N 64°34'.00 W APPENDIX BRAVO COASTAL AND ISLAND COURSES



# YACHT CLUB COSTA SMERALDA

Virgin Gorda

CHARTS FOR THE IMPORTANT TO RTOLA TO APPROX 43 n.m. COURSE N.: START - Anegada Island to STARBOARD - FINISH







Virgin Gorda

